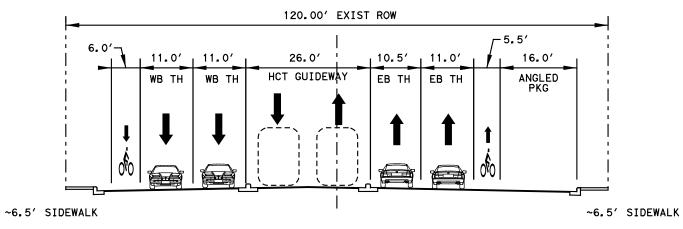


EXISTING TYPICAL SECTION

120.00' EXIST ROW

FROM SAN JACINTO BOULEVARD TO MEDICAL ARTS STREET APPROXIMATE ONLY



DEAN KEETON STREET ASSUMED BUILD TYPICAL SECTION FROM SAN JACINTO BOULEVARD TO MEDICAL ARTS STREET APPROXIMATE ONLY

NOTES:

- LANE DIMENSIONS ARE ESTIMATES ONLY. MAY CHANGE BASED ON TOPO.
- 2. HCT LANES FOR EXCLUSIVE USE.
- 3. 30 MPH POSTED SPEED ON DEAN KEETON STREET.
- CONCEPTUAL HCT GUIDEWAY SUBJECT TO CHANGE AS PROJECT DEFINITION ADVANCES.



AUSTIN URBAN RAIL PARTNERS, JV

TYPICAL SECTION PREPARED BY: LOCKWOOD, ANDREWS & NEWNAM, INC TBPE FIRM NO. 2614

NOT TO SCALE

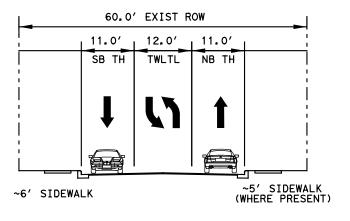
THIS DOCUMENT IS RELEASED FOR THE PURPOSE OF INTERIM REVIEW AND IS NOT TO BE USED FOR CONSTRUCTION, BIDDING, OR PERMITTING PURPOSES.

Supervised By: THOMAS J. GERRITY

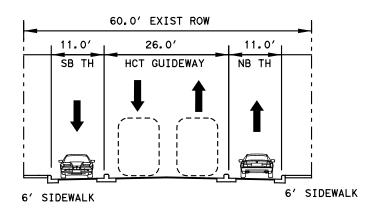
P.E. Serial No. <u>107330</u> Date: 7/16/2014

> TYPICAL SECTIONS DEAN KEETON

DSNs	CK:	DATE	JOB NO.	SHEET NO.		
DBNs	OV.					



MEDICAL ARTS STREET EXISTING TYPICAL SECTION FROM DEAN KEETON STREET TO RED RIVER STREET APPROXIMATE ONLY



MEDICAL ARTS STREET
ASSUMED BUILD TYPICAL SECTION
FROM DEAN KEETON STREET TO RED RIVER STREET
APPROXIMATE ONLY

NOTES:

- 1. LANE DIMENSIONS ARE ESTIMATES ONLY. MAY CHANGE BASED ON TOPO.
- 2. HCT LANES FOR EXCLUSIVE USE.
- 3. 30 MPH POSTED SPEED ON MEDICAL ARTS STREET.
- 4. CONCEPTUAL HCT GUIDEWAY SUBJECT TO CHANGE AS PROJECT DEFINITION ADVANCES.



AUSTIN URBAN RAIL PARTNERS, JV

TYPICAL SECTION PREPARED BY: LOCKWOOD, ANDREWS & NEWNAM, INC TBPE FIRM NO. 2614

NOT TO SCALE

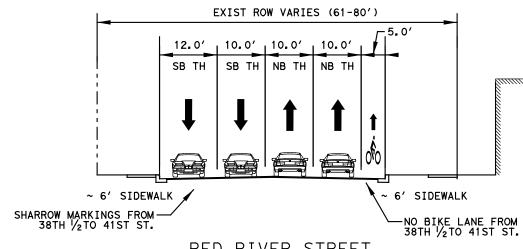
THIS DOCUMENT IS RELEASED FOR THE PURPOSE OF INTERIM REVIEW AND IS NOT TO BE USED FOR CONSTRUCTION, BIDDING, OR PERMITTING PURPOSES.

Supervised By: THOMAS J. GERRITY

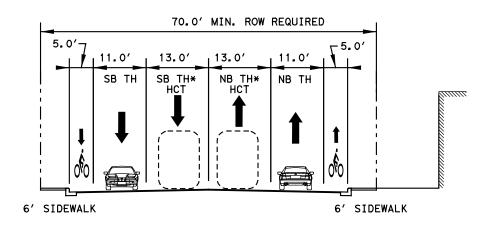
P.E. Serial No. <u>107330</u> Date: <u>7/16/2014</u>

TYPICAL SECTIONS MEDICAL ARTS

				_
DSNs	CK:	DATE	JOB NO.	SHEET NO.
DDNs	AV.			



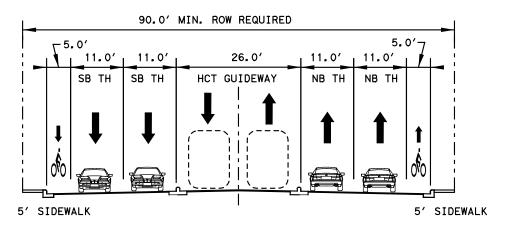
RED RIVER STREET
EXISTING TYPICAL SECTION
FROM 32ND STREET TO 41ST STREET
APPROXIMATE ONLY



RED RIVER STREET
ASSUMED BUILD TYPICAL SECTION - MIXED FLOW OPTION
FROM 32ND STREET TO 41ST STREET
APPROXIMATE ONLY

*LEFT TURNS PROHIBITED

ROW ACQUISITION MAY BE REQUIRED; PENDING FURTHER DEVELOPMENT OF GUIDEWAY AND ROADWAY ALIGNMENT.



RED RIVER STREET
ASSUMED BUILD TYPICAL SECTION - EXCL. GUIDEWAY OPTION
CENTER RUNNING WITH FOUR VEHICLE LANES


FROM 32ND STREET TO 41ST STREET APPROXIMATE ONLY

ROW ACQUISITION (WITH POTENTIAL RELOCATIONS)
FROM RESIDENTIAL PROPERTIES
REQUIRED FROM 32ND ST TO 38TH 1/2 ST

ROW ACQUISITION FROM HANCOCK GOLF COURSE REQUIRED FROM 38TH $^{\prime}\!\!/_{2}$ ST TO 41ST ST

NOTES:

- 1. LANE DIMENSIONS ARE ESTIMATES ONLY. MAY CHANGE BASED ON TOPO.
- 2. ADJACENT BUILDINGS INCLUDE RESIDENTIAL AND MULTI-FAMILY.
- HCT LANES FOR EXCLUSIVE USE.
- 1. 35 MPH POSTED SPEED ON RED RIVER.
- 5. CONCEPTUAL HCT GUIDEWAY SUBJECT TO CHANGE AS PROJECT DEFINITION ADVANCES.



AUSTIN URBAN RAIL PARTNERS, JV

TYPICAL SECTION PREPARED BY: LOCKWOOD, ANDREWS & NEWNAM, INC TBPE FIRM NO. 2614

NOT TO SCALE

THIS DOCUMENT IS RELEASED FOR THE PURPOSE OF INTERIM REVIEW AND IS NOT TO BE USED FOR CONSTRUCTION, BIDDING, OR PERMITTING PURPOSES.

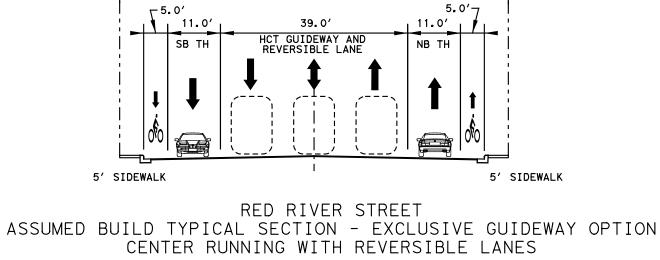
Supervised By: THOMAS J. GERRITY

P.E. Serial No. <u>107330</u>

Date: 7/16/2014

TYPICAL SECTIONS
RED RIVER
1 OF 2

SNs CK: DATE JOB NO. SHEET NO.

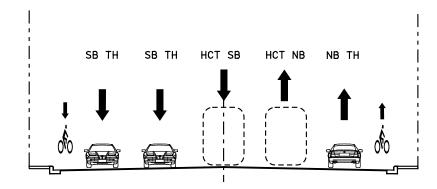


81.0' MIN. ROW REQUIRED

FROM 32ND STREET TO 41ST STREET APPROXIMATE ONLY

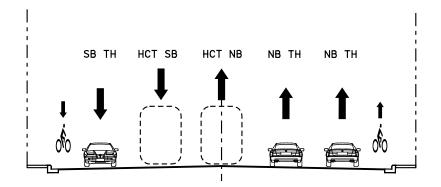
ROW ACQUISITION (WITH POTENTIAL RELOCATIONS)
FROM RESIDENTIAL PROPERTIES
REQUIRED FROM 32ND ST TO 38TH 1/2 ST

ROW ACQUISITION FROM HANCOCK GOLF COURSE REQUIRED FROM 38TH $\frac{1}{2}$ ST TO 41ST ST



PEAK DIRECTION 1 OPERATIONS

FROM 32ND STREET TO 41ST STREET APPROXIMATE ONLY



PEAK DIRECTION 2 OPERATIONS

FROM 32ND STREET TO 41ST STREET APPROXIMATE ONLY

NOTES:

- 1. LANE DIMENSIONS ARE ESTIMATES ONLY. MAY CHANGE BASED ON TOPO.
- 2. ADJACENT BUILDINGS INCLUDE RESIDENTIAL AND MULTI-FAMILY.
- 3. HCT LANES FOR EXCLUSIVE USE.
- 4. LEFT TURNS ACROSS GUIDEWAY RESTRICTED TO SIGNALIZED INTERSECTIONS.
- 5. MINIMUM ROW DOES NOT INCLUDE OVERHEAD SIGNAGE TO FACILITATE REVERSIBLE OPERATIONS.
- 6. CONCEPTUAL HCT GUIDEWAY SUBJECT TO CHANGE AS PROJECT DEFINITION ADVANCES.



AUSTIN URBAN RAIL PARTNERS, JV

TYPICAL SECTION PREPARED BY: LOCKWOOD, ANDREWS & NEWNAM, INC TBPE FIRM NO. 2614

NOT TO SCALE

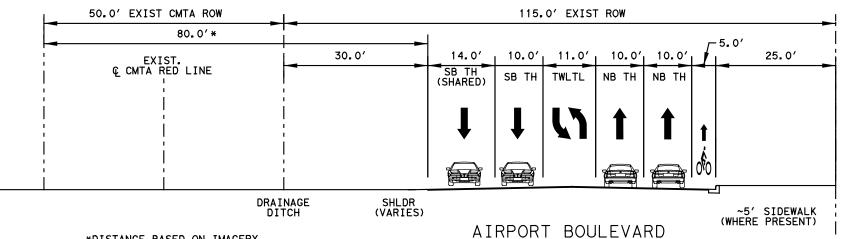
THIS DOCUMENT IS RELEASED FOR THE PURPOSE OF INTERIM REVIEW AND IS NOT TO BE USED FOR CONSTRUCTION, BIDDING, OR PERMITTING PURPOSES.

Supervised By: THOMAS J. GERRITY

P.E. Serial No. <u>107330</u> Date: <u>7/16/2014</u>

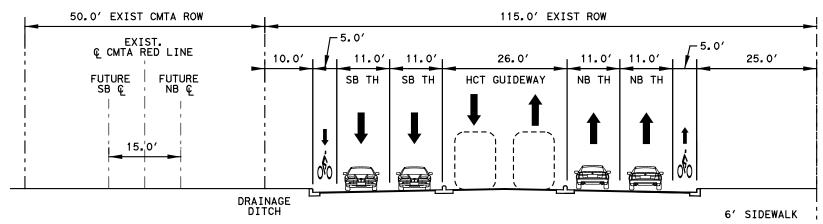
TYPICAL SECTIONS RED RIVER 2 OF 2

DSNs	CK:	DATE	JOB NO.	SHEET NO.
DDM				

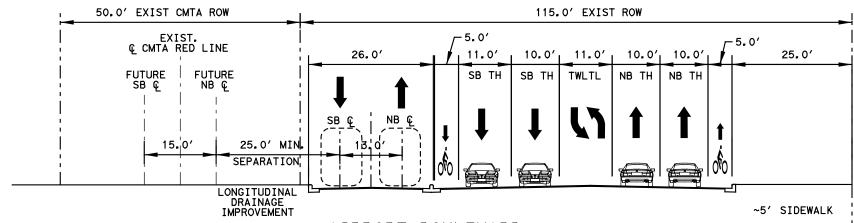


*DISTANCE BASED ON IMAGERY FROM FENCE ON CLARKSON TO AIRPORT BLVD WEST EOP AIRPORT BOULEVARD EXISTING TYPICAL SECTION

FROM 45TH STREET TO 53RD 1/2 STREET APPROXIMATE ONLY



AIRPORT BOULEVARD
ASSUMED BUILD TYPICAL SECTION - CENTER RUNNING OPTION
FROM 45TH STREET TO 53RD 1/2 STREET
APPROXIMATE ONLY



AIRPORT BOULEVARD
ASSUMED BUILD TYPICAL SECTION - SIDE RUNNING OPTION

FROM 45TH STREET TO 53RD $\frac{1}{2}$ STREET APPROXIMATE ONLY

NOTES:

- LANE DIMENSIONS ARE ESTIMATES ONLY. MAY CHANGE BASED ON TOPO.
- 2. HCT LANES FOR EXCLUSIVE USE.
- 3. FINAL DESIGN TO BE COORDINATED WITH AIRPORT BOULEVARD CORRIDOR DEVELOPMENT PROGRAM (COA, FEB. 2014)
- 4. POSTED SPEED 40 MPH ON AIRPORT BLVD.
- 5. CONCEPTUAL HCT GUIDEWAY SUBJECT TO CHANGE AS PROJECT DEFINITION ADVANCES.



AUSTIN URBAN RAIL PARTNERS, JV

TYPICAL SECTION PREPARED BY: LOCKWOOD, ANDREWS & NEWNAM, INC TBPE FIRM NO. 2614

NOT TO SCALE

THIS DOCUMENT IS RELEASED FOR THE PURPOSE OF INTERIM REVIEW AND IS NOT TO BE USED FOR CONSTRUCTION, BIDDING, OR PERMITTING PURPOSES.

Supervised By: THOMAS J. GERRITY

P.E. Serial No. <u>107330</u> Date: <u>7/16/2014</u>

> TYPICAL SECTIONS AIRPORT BOULEVARD 1 OF 2

DSNs CKs DATE JOB NO. SHEET NO.